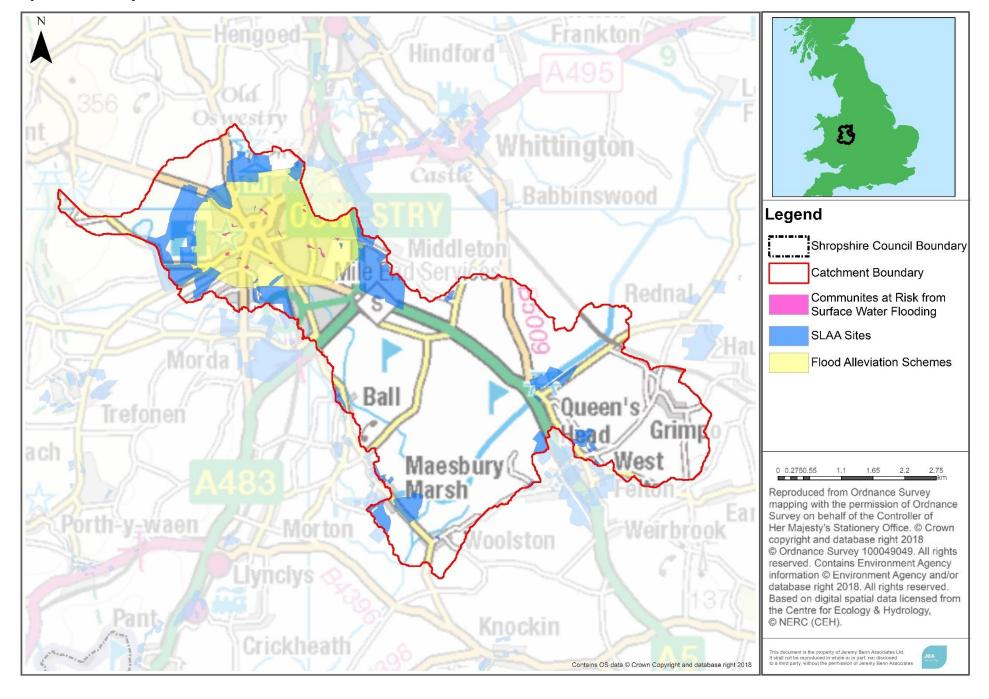
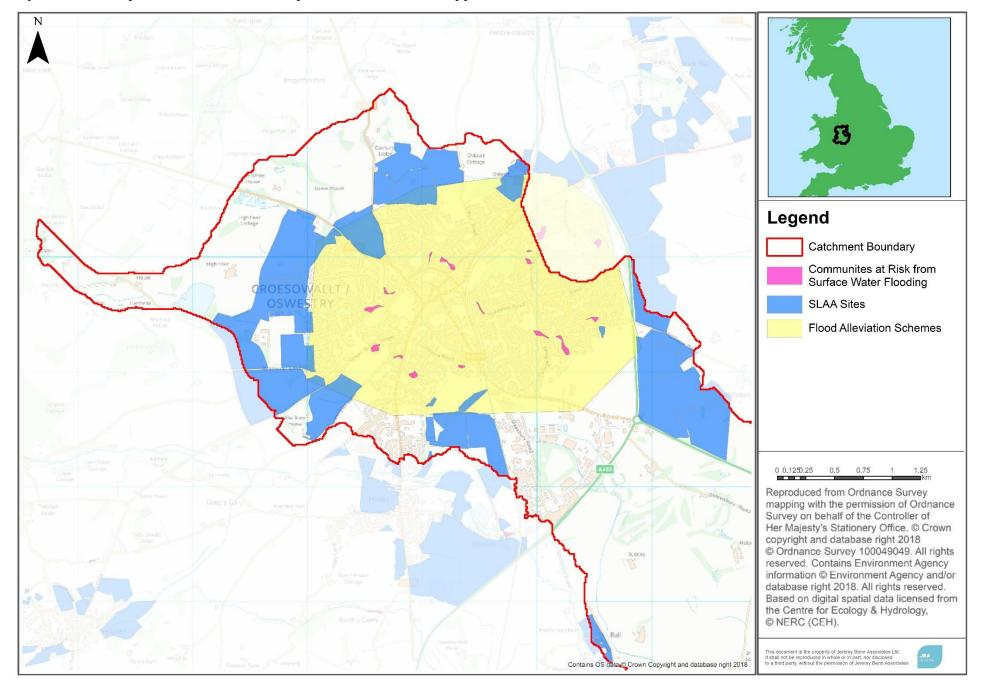
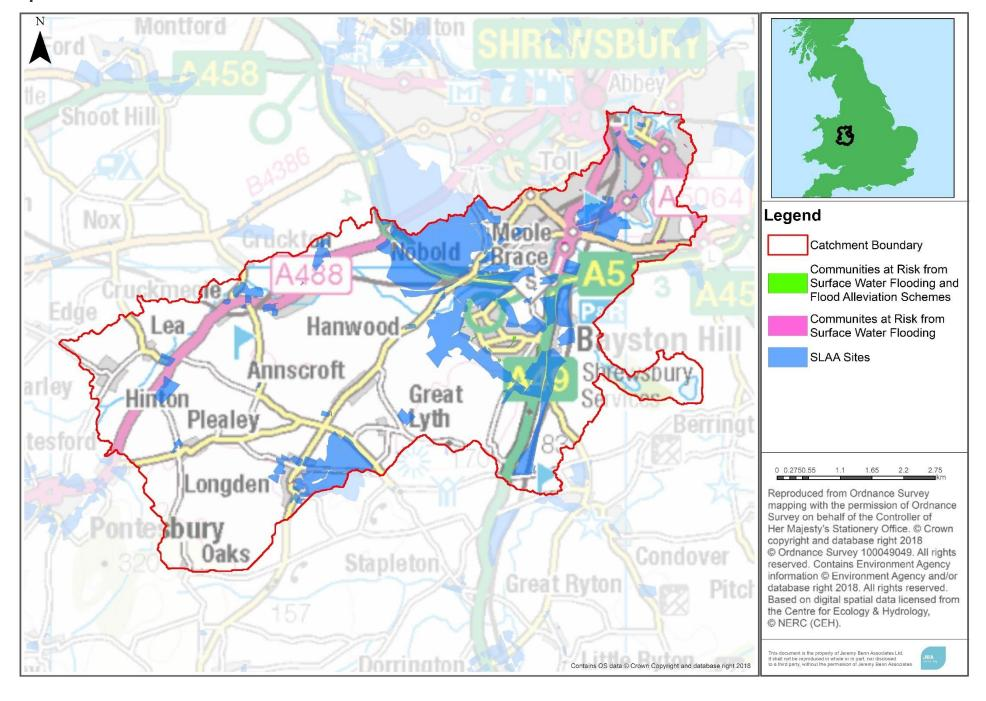
**Map of Oswestry Brook catchment** 



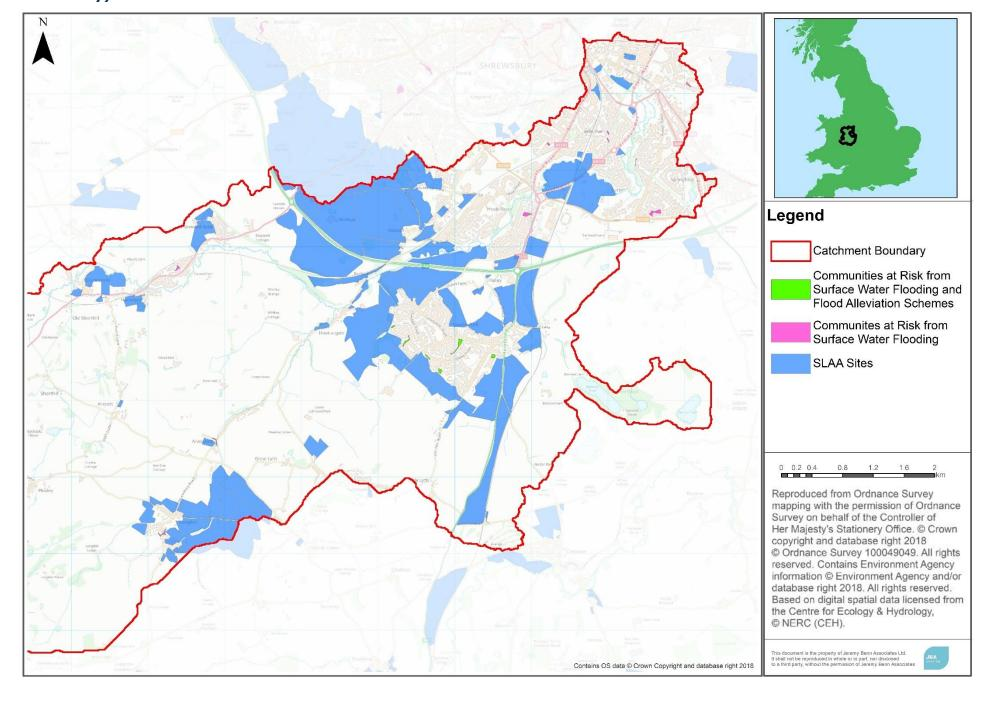
### Map of Oswestry Brook catchment - (zoomed to Oswestry)



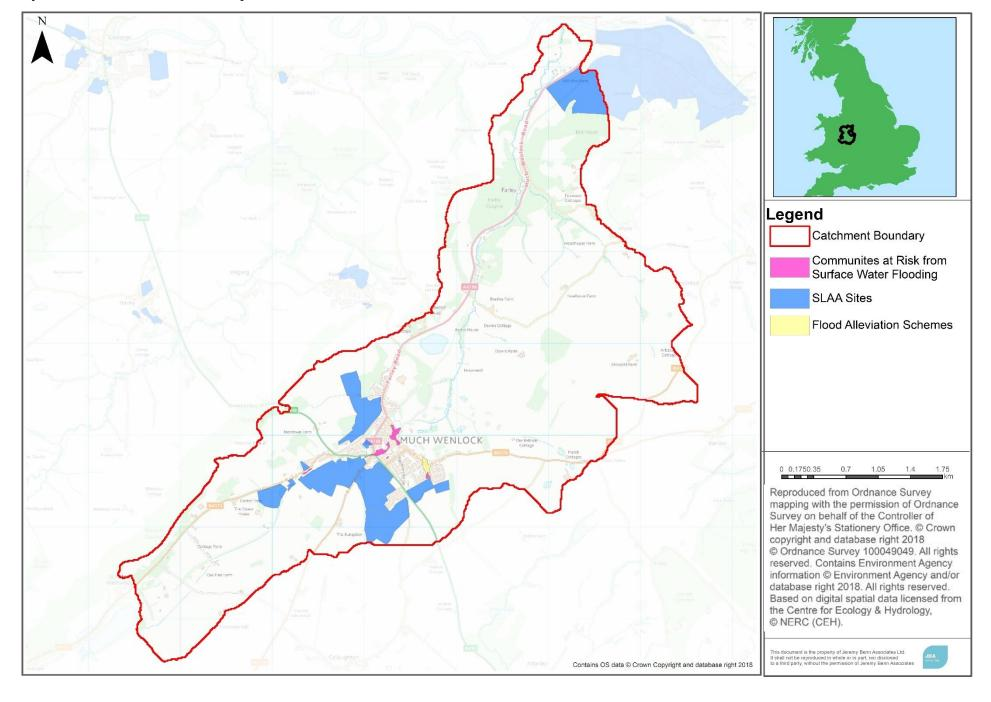
Map of Rea Brook - confluence with Pontesford Brook to confluence with River Severn catchment



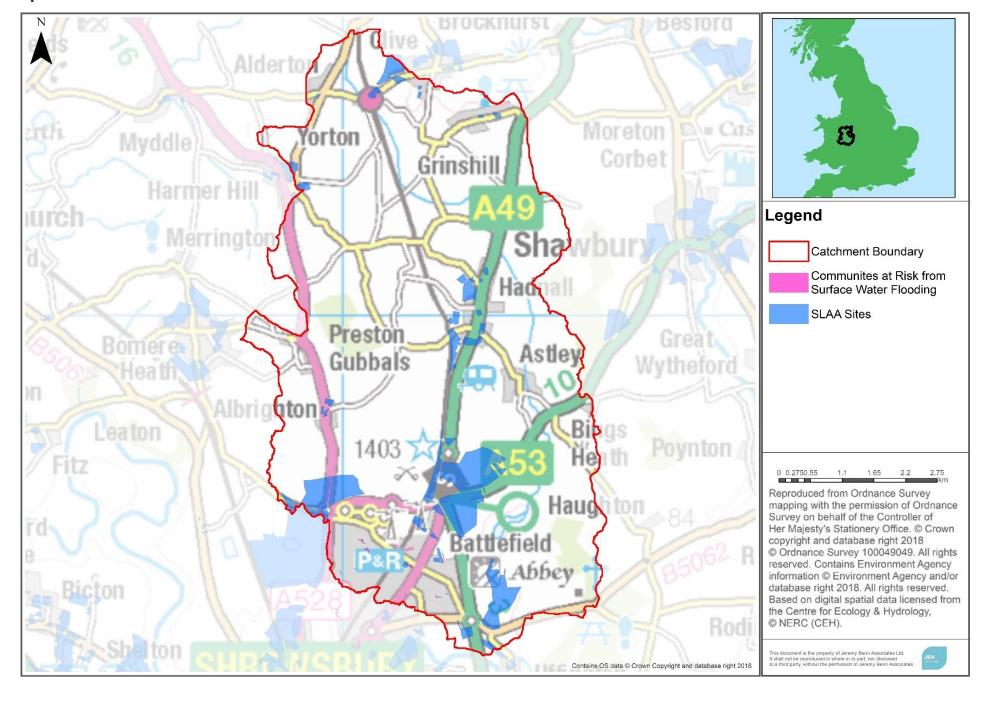
# Map of Rea Brook – confluence with Pontesford Brook to confluence with River Severn catchment (zoomed to Shrewsbury)



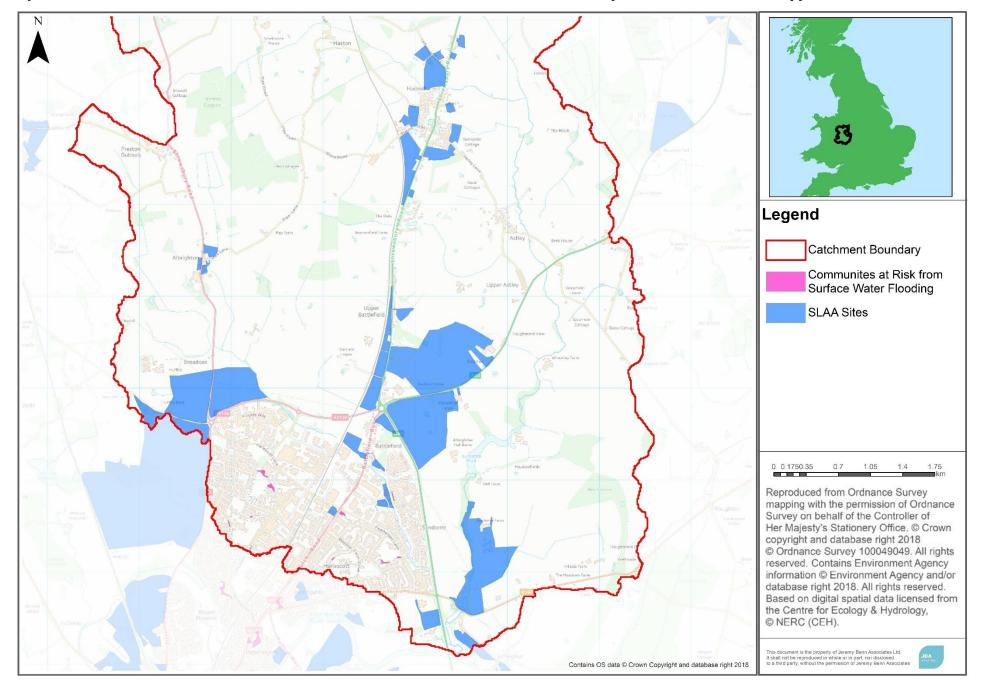
Map of Much Wenlock - Farley Brook to confluence with River Severn catchment



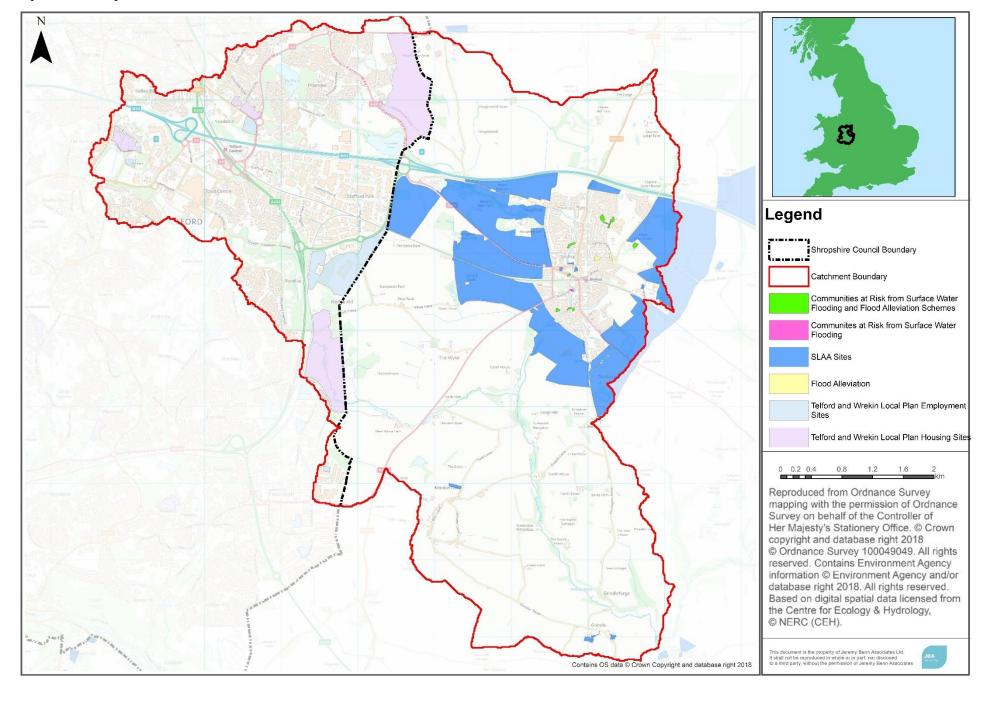
Map of Sundorne Brook - source to confluence with River Severn catchment



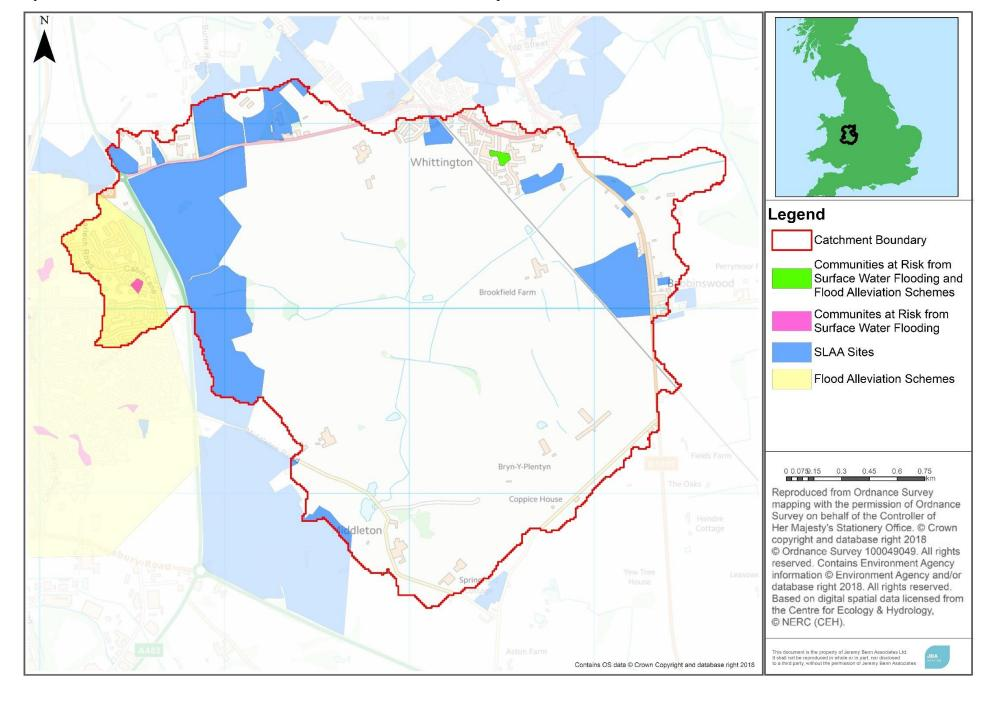
Map of Sundorne Brook – source to confluence with River Severn catchment (zoomed to Shrewsbury)



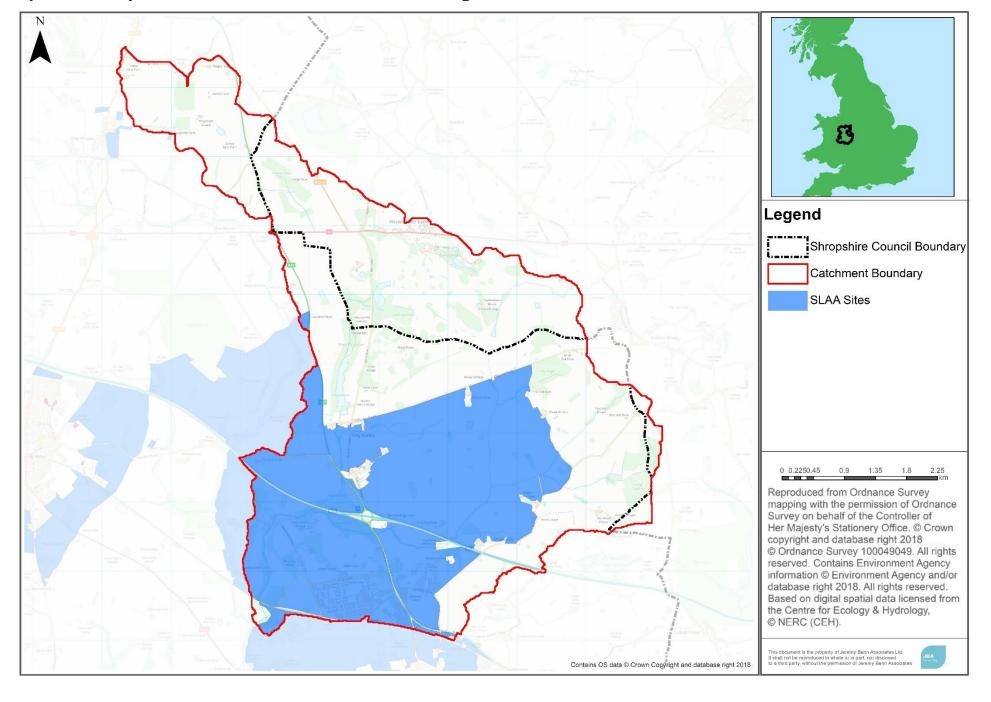
Map of Wesley Brook - source to confluence with River Worfe



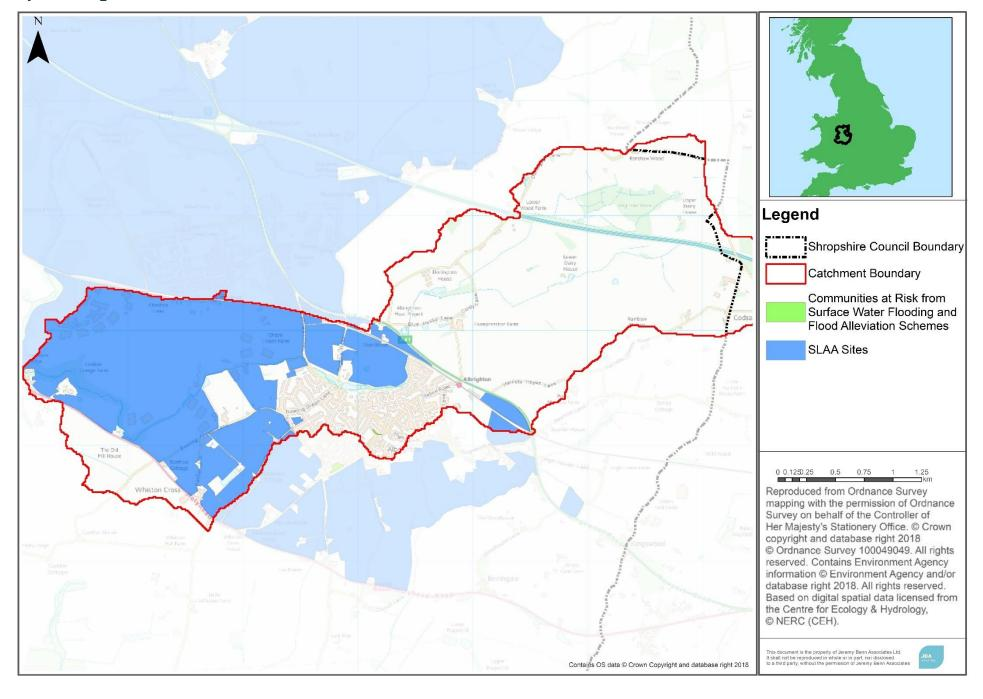
Map of Common Brook - source to confluence with River Perry



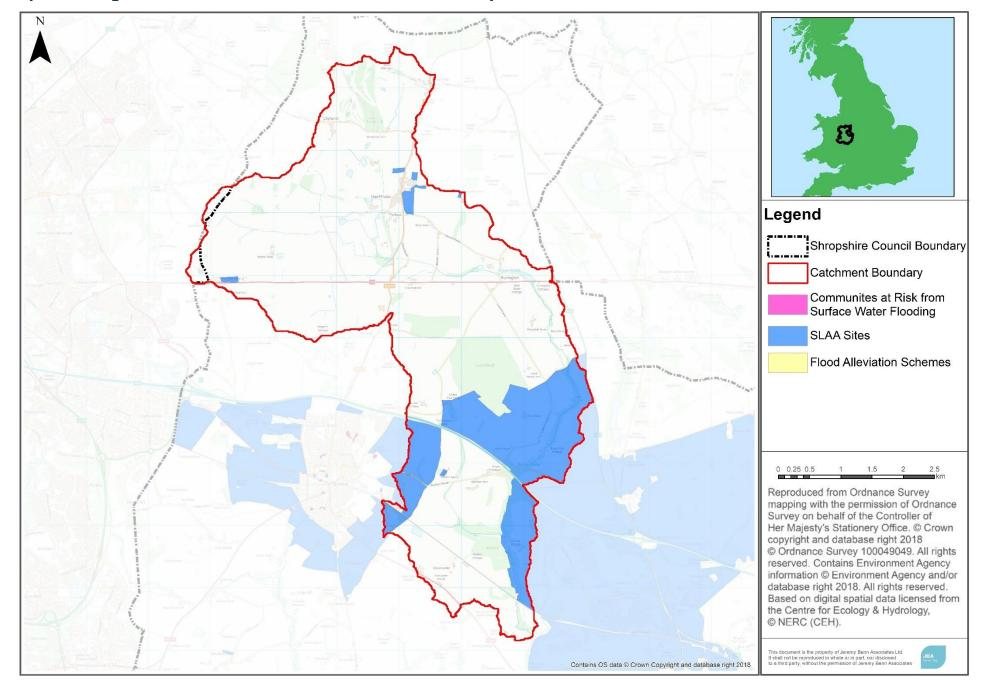
**Map of Neachley Brook – source to confluence with Burlington Brook** 



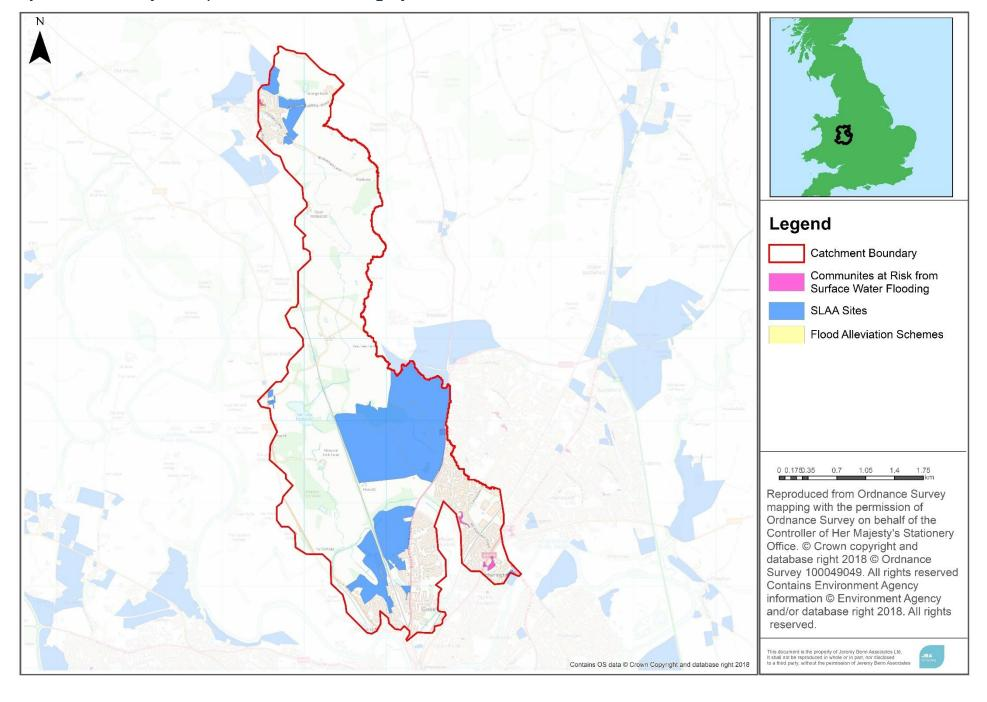
Map of Albrighton Brook - source to confluence with River Worfe



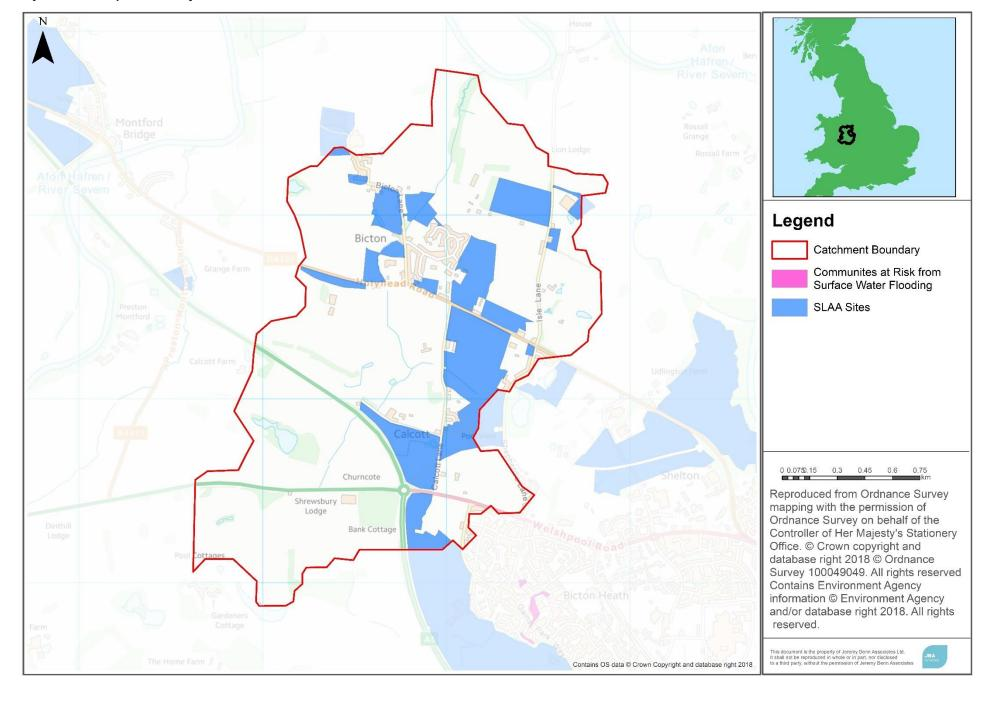
**Map of Burlington Brook – source to confluence with Neachley Brook** 



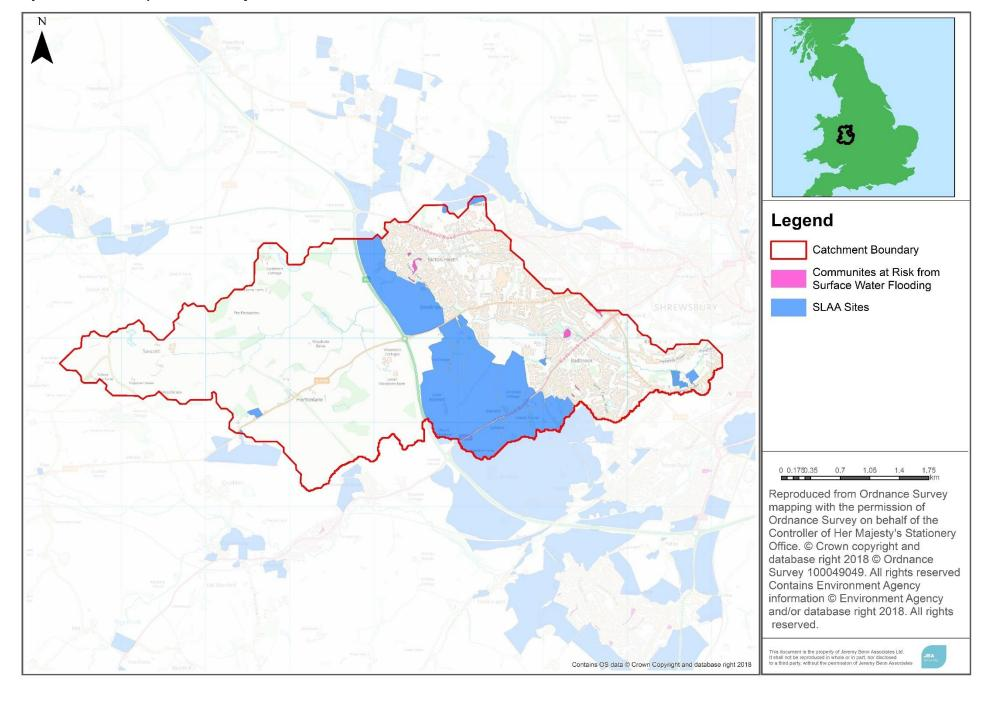
Map of Shrewsbury North, Bomere Heath to Bagley Brook sub-catchment



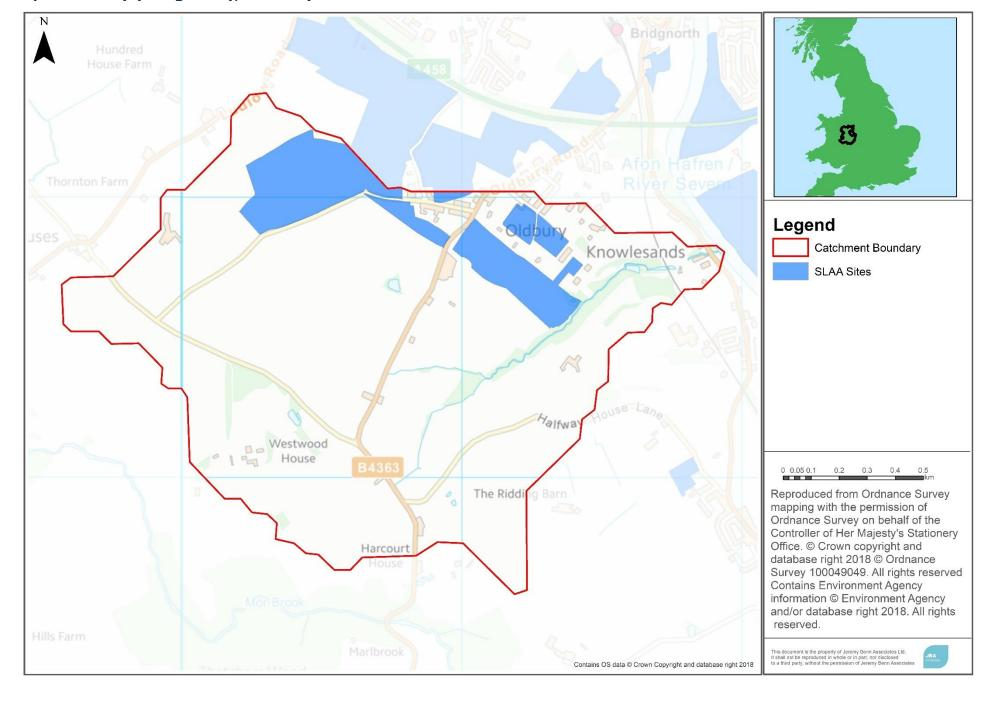
### Map of Bicton, tributary of the River Severn sub-catchment



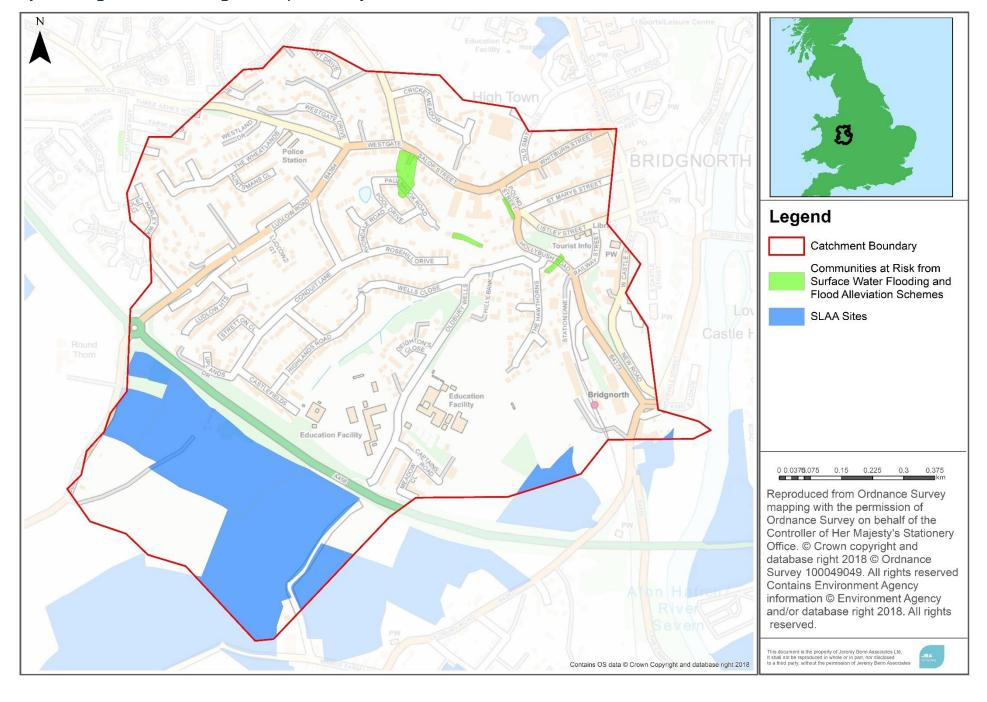
## Map of Rad Brook, Shrewsbury sub-catchment



### Map of Oldbury (Bridgnorth), tributary of the River Severn sub-catchment



Map of Bridgnorth West: High Town, tributary of the River Severn sub-catchment



Map of East of Bridgnorth: Between Bridgnorth and Stanmore sub-catchment

